				4))	NO UT	¥	^{P}HOO	4121	/	
		S DEPARTMENT O		ERIOR		1	TATE: Arizona	1	· · · · · · · · · · · · · · · · · · ·	
	NATIONAL REGISTER OF HISTORIC PLACES INVENTORY - NOMINATION FORM					COUNTY: Apache FOR NPS USE ONLY			ONLY	- <u>·</u>
	(Type all entries	- complete an	nlicable se	ections)			ENTRYN		DATI	E
1. 1	NAME					l			1	
	COMMON:					GITT	TITIS			
	Canyon de Chelly N AND/OR HISTORIC:	ational Mon	ument	<u></u>	- And	101				_
2					-17	20	a w	191		
	STREET AND NUMBER:				4	E 1	<u> </u>	10		
	BOX 588				<u> </u>	res ~	T'E	F-		
	Chinle, Arizona						s X	<u> </u>		
					Dache	टीग	TIST	y	COD	_
3. (Arizona CLASSIFICATION		I	<u>or</u> ut	Jacie				00	<u> </u>
	CATEGORY (Check One)		OWNERSHI	Ρ		ST	ATUS		ESSIBLE	- 1
	District [X] Building	Public []	Public Ac	quisition:		Occupied	2	C Yes:		
	Site Structure	Private 🗌	In Pro			Unoccupi	ed [tricted	x
	Object 🗌	Both 🗌 Indian x	Being	Considered	d 🗋	Preservat in pre	_	No:	estricted	
	1.							•		
	PRESENT USE (Check One or M									
	Agricultural 🙀 Governm	ent 🗌 Pa				nsportatio	on 🗌	Comm	ents	
		ent 🗌 Pa al 🗌 Pri	rk Ivate Resid ligious	lence [nsportatio er (Speci	on 🗌		ents	
	Agricultural 🙀 Governm Commercial 🗌 Industria Educational 🗌 Military Entertainment 🗌 Museum	ent 🗌 Pa al 🗌 Pri 🗌 Re	vate Resid	ience [X Othe	-	on 🗌		ents	
4. 0	Agricultural 😨 Governm Commercial 🗌 Industria Educational 🗌 Military	ent 🗌 Pa al 🗌 Pri 🗌 Re	vate Resid ligious	ience [X Othe	-	on 🗌		ents	
4. 0	Agricultural 🔀 Governm Commercial 🗌 Industria Educational 🗌 Military Entertainment 🗌 Museum OWNER OF PROPERTY	ent Pa Al Pri Re Sci	vate Resid ligious	ience [X Othe	-	on 🗌		ents	
4. 0	Agricultural X Governm Commercial Industria Educational Military Entertainment Museum OWNER OF PROPERTY OWNERS NAME:	ent Pa Al Pri Re Sci	vate Resid ligious	ience [X Othe	-	on 🗌		ents	
	Agricultural X Governm Commercial Industria Educational Military Entertainment Museum OWNER OF PROPERTY OWNERS NAME: Navajo Indian Trik	ent Pa Al Pri Re Sci	vate Resid ligious	ience [X Other	er (Speci	on 🗌		CODE	
	Agricultural X Governm Commercial Industria Educational Military Entertainment Museum OWNER OF PROPERTY OWNERS NAME: Navajo Indian Trik STREET AND NUMBER: CITY OR TOWN: Window Rock	ent Pa al Pri Re Sci	vate Resid ligious	ience [x Other	er (Speci	on 🗌			
5. 1	Agricultural X Governm Commercial Industria Educational Military Entertainment Museum OWNER OF PROPERTY OWNERS NAME: Navajo Indian Trik STREET AND NUMBER: City or town:	ent Pa la Pri Re Sci De RIPTION	vate Resid ligious	ience [X Other	er (Speci	on 🗌		CODE	
5. L	Agricultural Governm Commercial Industria Educational Military Entertainment Museum OWNER OF PROPERTY OWNERS NAME: Navajo Indian Trik STREET AND NUMBER: CITY OR TOWN: Window Rock LOCATION OF LEGAL DESC COURTHOUSE, REGISTRY OF D 46 Stat. 1161	ent Pa la Pri Re Sci De RIPTION	vate Resid ligious	ience [X Other	er (Speci	on 🗌		CODE	
5. L	Agricultural Governm Commercial Industria Educational Military Entertainment Museum OWNER OF PROPERTY OWNERS NAME: Navajo Indian Trik STREET AND NUMBER: CITY OR TOWN: Window Rock LOCATION OF LEGAL DESC COURTHOUSE, REGISTRY OF D 46 Stat. 1161 STREET AND NUMBER:	ent Pa la Pri Re Sci De RIPTION	vate Resid ligious	ience [X Other	er (Speci	on 🗌		CODE	
<u>5. 1</u>	Agricultural Governm Commercial Industria Educational Military Entertainment Museum OWNER OF PROPERTY OWNERS NAME: Navajo Indian Trik STREET AND NUMBER: CITY OR TOWN: Window Rock LOCATION OF LEGAL DESC COURTHOUSE, REGISTRY OF D 46 Stat. 1161 STREET AND NUMBER: National Archives CITY OR TOWN:	ent Pa la Pri Re Sci De RIPTION	vate Resid ligious	ience [X Othe	er (Speci	on 🗌		CODE OZ CODE	
5.1	Agricultural Governm Commercial Industria Educational Military Entertainment Museum OWNER OF PROPERTY OWNERS NAME: Navajo Indian Trik STREET AND NUMBER: CITY OR TOWN: Window Rock OCATION OF LEGAL DESC COURTHOUSE, REGISTRY OF D 46 Stat. 1161 STREET AND NUMBER: National Archives CITY OR TOWN: Washington	ent Pa Al Pri Re Sci De RIPTION DEEDS, ETC:	vate Resid	ience [X Othe	er (Speci	on 🗌		CODE OZ	
[<u>5.</u> L	Agricultural Governm Commercial Industria Educational Military Entertainment Museum OWNER OF PROPERTY OWNERS NAME: Navajo Indian Trik STREET AND NUMBER: CITY OR TOWN: Window Rock LOCATION OF LEGAL DESC COURTHOUSE, REGISTRY OF D 46 Stat. 1161 STREET AND NUMBER: National Archives CITY OR TOWN:	ent Pa Al Pri Re Sci Sci Se NO RIPTION DEEDS, ÉTC: NOMINATED PROP	vate Resid	ience [X Othe	er (Speci	on 🗌		CODE OZ CODE	
5. L	Agricultural Governm Commercial Industria Educational Military Entertainment Museum OWNER OF PROPERTY OWNERS NAME: Navajo Indian Trik STREET AND NUMBER: CITY OR TOWN: Window Rock LOCATION OF LEGAL DESC COURTHOUSE, REGISTRY OF D 46 Stat. 1161 STREET AND NUMBER: National Archives CITY OR TOWN: Washington APPROXIMATE ACREAGE OF N	ent Pa Al Pri Re Sci Sci Se NO RIPTION DEEDS, ÉTC: NOMINATED PROP	vate Resid	ience [X Othe	er (Speci	on 🗌		CODE OZ CODE	
5. L	Agricultural Governm Commercial Industria Educational Military Entertainment Museum OWNER OF PROPERTY OWNERS NAME: Navajo Indian Trik STREET AND NUMBER: CITY OR TOWN: Window Rock LOCATION OF LEGAL DESC COURTHOUSE, REGISTRY OF D 46 Stat. 1161 STREET AND NUMBER: National Archives CITY OR TOWN: Washington APPROXIMATE ACREAGE OF N REPRESENTATION IN EXIST	ent Pa Al Pri Re Sci Sci Se NO RIPTION DEEDS, ÉTC: NOMINATED PROP	vate Resid		X Othe	er (Speci	m [] fy) []		CODE OZ CODE	
5. L	Agricultural Governm Commercial Industria Educational Military Entertainment Museum OWNER OF PROPERTY OWNERS NAME: Navajo Indian Trik STREET AND NUMBER: CITY OR TOWN: Window Rock LOCATION OF LEGAL DESC COURTHOUSE, REGISTRY OF D 46 Stat. 1161 STREET AND NUMBER: National Archives CITY OR TOWN: Washington APPROXIMATE ACREAGE OF N REPRESENTATION IN EXIST TITLE OF SURVEY:	ent Pa AI Pri Re Sci De RIPTION FEEDS, ETC: NOMINATED PROP ING SURVEYS	vate Resid		X Othe	er (Speci	m [] fy) []		CODE OZ CODE	
5. L	Agricultural Governm Commercial Industria Educational Military Entertainment Museum OWNER OF PROPERTY OWNERS NAME: Navajo Indian Trik STREET AND NUMBER: City or town: Window Rock LOCATION OF LEGAL DESC COURTHOUSE, REGISTRY OF D 46 Stat. 1161 STREET AND NUMBER: National Archives CITY OR TOWN: Washington APPROXIMATE ACREAGE OF N REPRESENTATION IN EXIST TITLE OF SURVEY:	ent Pa AI Pri Re Sci De RIPTION FEEDS, ETC: NOMINATED PROP ING SURVEYS	vate Resid		X Othe	er (Speci	m [] fy) []		CODE OZ CODE	
5. L	Agricultural Governm Commercial Industria Educational Military Entertainment Museum OWNER OF PROPERTY OWNERS NAME: Navajo Indian Trik STREET AND NUMBER: City or town: Window Rock LOCATION OF LEGAL DESC COURTHOUSE, REGISTRY OF D 46 Stat. 1161 STREET AND NUMBER: National Archives CITY OR TOWN: Washington APPROXIMATE ACREAGE OF N REPRESENTATION IN EXIST TITLE OF SURVEY: DATE OF SURVEY: DATE OF SURVEY:	ent Pa AI Pri Re Sci De RIPTION FEEDS, ETC: NOMINATED PROP ING SURVEYS	vate Resid		X Othe	er (Speci	m [] fy) []		CODE OZ CODE	
5. L	Agricultural Governm Commercial Industria Educational Military Entertainment Museum OWNER OF PROPERTY OWNERS NAME: Navajo Indian Trik STREET AND NUMBER: City or town: Window Rock LOCATION OF LEGAL DESC COURTHOUSE, REGISTRY OF D 46 Stat. 1161 STREET AND NUMBER: National Archives CITY OR TOWN: Washington APPROXIMATE ACREAGE OF N REPRESENTATION IN EXIST TITLE OF SURVEY: DATE OF SURVEY: DATE OF SURVEY:	ent Pa AI Pri Re Sci De RIPTION FEEDS, ETC: NOMINATED PROP ING SURVEYS	vate Resid		X Othe	er (Speci	m [] fy) []		CODE OZ CODE	

7. DESCRIPTION	
(Check One) CONDITION Excellent Good Fair Deteriorated Ruins TUnexposed	
(Check One) (Check One)	
INTEGRITY Altered Unaltered 🙀 Moved 🗌 Original Site 🙀	
DESCRIBE THE PRESENT AND ORIGINAL (<i>if known</i>) Physical Appearance	
The Rio de Chelly rises near the Chuska Mountains close to	
the Arizona-New Mexico line and winds a tortuous course west- ward emptying into the Chinle Wash just west of the monument.	-
Except for the last few miles, the Rio de Chelly and its	197
tributaries are enclosed by vertical-walled canyons which range k	, Kol
in depth from about 1000 feet to only 30 feet at the mouth of RECE.	B
Conform de cherry proport	12 12
The streams of this region flow during the rainy seasons and have the	s" FI
during the spring function of mountain shows, at other times where	
they are dry.	T6.
Sandstones, chiefly the De Chelly formation of Permian age,	
laid down more than 200 million years ago, compose the canyon	
walls. The reddish hue of the cliffs varies in intensity with	S S
the time of day.	m
In the canyons are ruins of several hundred prehistoric Indian	
villages, most of them built between A.D. 350 and 1300. The	– z
earliest known Indian occupants constructed individual, circular pithouses, so called because the lower parts of the dwellings	s
were pits dug into the ground. Their chief weapon was a spear-	
throwing device, now called an atlatl. Not until later did they	ਸ
use the bow and arrow. They grew crops of maize and squash and made excellent baskets, sandals, and other woven articles;	C
but they did not make pottery. Because of their fine basketry,	n
these earliest Indians are commonly referred to as Basket-	
makers.	_
In later centuries, the Basketmakers adopted many new ideas	o z
which were introduced into this area, such as the making of	s
pottery, the bow and arrow, and bean cultivation. The style	
of their houses gradually changed through the years until finally they were no longer living in pithouses but were	
building rectangular houses of stone masonry above the ground	
which were connected together in compact villages. These	a.
changes basically altered Basketmaker life; and, because of the new "apartment house" style of their homes, the canyon	
dwellers after 700 are called Pueblos. Pueblo is the	
Spanish word for village, and it refers to the compact village	
life of these later people. Most of the large cliff houses	
in these canyons were built between 1100 and 1300, in the Pueblo period.	
racoro perioa.	
During the 1200's, a prolonged drought parched what is now	
the Four Corners region of Arizona, Utah, Colorado, and New	
Mexico. About 1300, the drought, and perhaps other causes, forced the people of Canyon de Chelly and other nearby Pueblo	

Form 10-300a (July 1969) UNITED STATES DEPARTMENT OF THE INTERIOR NATIONAL PARK SERVICE STATE

Arizona

Apache

FOR NPS USE ONLY

DATE

ENTRY NUMBER

NATIONAL REGISTER OF HISTORIC PLACES

INVENTORY - NOMINATION FORM

(Continuation Sheet)

(Number all entries)

7. Description (Continued)

centers to abandon their homes and scatter to other parts the Southwest. Some of the present-day Pueblo Indians of Arizona and New Mexico are descendants of these prevision people.

The canyons continued to be occupied sporadically by the and Hopi Indians of Arizona, also related to these Pueblo people The Hopi were probably here only during the times when they were growing and harvesting crops.

About 1700 the Navajo Indians, who were then concentrated in northern New Mexico, began to occupy Canyon de Chelly. An aggressive people related culturally and linguistically to the various Apache Indians in the Southwest, they raided for a century and a half the Pueblo Indian villages and Spanish settlements along the Rio Grande Valley. These attacks inspired the successive governments of New Mexico (Spanish, Mexican, and United States) to make reprisals, and Canyon de Chelly became one of the chief Navajo strongholds.

In 1805 a Spanish punitive expedition under Lt. Antonio Narbona, who later became governor of the Province of New Mexico, fought an all-day battle with a band of Navajos fortified in a rock shelter in Canyon del Muerto. Narbona's official report to the governor stated that 115 Navajos were killed, including 90 warriors. Because of this, the rock shelter is called Massacre Cave.

Navajo raids continued into the American period. A military campaign was begun, and in 1864 a detachment of United States cavalry under Kit Carson engaged the Navajos in Canyon de Chelly. The raiding was brought to an end by the removal of more than 8,000 Navajos to new lands in eastern New Mexico. This first reservation experiment failed, and after 4 years the Navajos were permitted to return to their homeland.

Today, many Navajos are salaried employees. They still farm in a limited way, but sheep herding, which they acquired from the Spaniards in the 1700's, is declining among them. Their distinctive circular houses of logs and poles are called hogans.


GNIFICANCE								
PERIOD (Check One of	or More as A	(ppropriate)						
Pre-Columbi	an 🔀			18th Centu	y 🛣	20th Century	X	
15th Century				19th Century 🕱				
SPECIFIC DATE(S) (I	f Applicabl	e and Known)						
AREAS OF SIGNIFICA	NCE (Che	ck One or More as	Appropri	ate)				
Abor iginal		Education		Political		Urban Planning		
Prehistoric	X	Engineering		Religion/Phi-		Other (Specify)		
Historic	x	Industry		losophy				
Agriculture		Invention		Science				
Art		Landscape		Sculpture				
Commerce		Architecture		Social/Human-	· ·			
Communicatio	ns 🗌	Literature		itarian				
Conservation		Military		Theater				
		Music		Transportation				

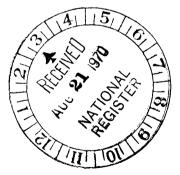
STATEMENT OF SIGNIFICANCE (Include Personages, Dates, Events, Etc.)

Canyon de Chelly National Monument preserves the remains of aboriginal Anasazi ruins from the Basketmaker II, ca. AD350 through Pueblo III, ca. AD 1300, periods. It contains several large and hundreds of small excellently preserved sites of the prehistoric Anasazi. Many of the sites are cliff dwellings containing large amounts of dry, cultural debris.

In addition, 18th, 19th and 20th century A.D. sites of Navajo occupancy remain in the monument. The monument is occupied by Navajo Indians who farm and graze the Canyons today.

Canyon de Chelly was the site of Carson's campaign of 1864 which ended the American wars with the Navajo.





SEE INSTRUCTIONS

5. F .

D		heological	-		of Canyon de Chelly versity, Cambridge	•		
	Americ Instit Ior i is, Earl	Ruins of Ca an Ethnolog aution, Wash	y, 161 ington	th n,		thsonian		
		Cave, in Na	tural	Hj	story, Vol. 42, No	. 2 pp 127-1	38 (CON	
	APHICAL DATA		-e		LATITUDE AND LON	GITUDE COORDINA	TES .	
	NG A RECTANGLE LOC			0 R	DEFINING THE CENTER			
CORNER	LATITUDE	LONGITUE	Ε		LATITUDE	LONGITUD	E	
NW	Degrees Minutes Seconds 36 ° 17 ' 2 " 36 ° 17 ' 2 " 35 ° 59 ' 40 " 35 ° 59 ' 40 "	109 ° 32 , 109 ° 7 , 109 ° 7 ,	31 . 40 .		Degrees Minutes Seconds O , *	Degrees Minutes o /	Seconds "	
LIST ALL	STATES AND COUNTIE	S FOR PROPERTI	ES OVER	LAF	PING STATE OR COUNTY B	DUNDARIES		
STATE:	A		CODE	C	OUNTY		CODE	
STATE:	Arizona		CODE	- c	Apache		CODE	
STATE:	u		CODE		OUNTY:		CODE	
STATE:			CODE	c	OUNTY:		CODE	
FORM	PREPARED BY							
	arles B. Voll, A	rcheologist	;					
ORGANIZ					<u></u>	DATE		
	ional Park Serv	rice, Navajo	Land	s (roup	Aug. 11,	1970	
	<u>588</u>			-			- <u>r</u>	
CITY OR				STATE CODE				
<u>Chi</u> STATE	nle, LIAISON OFFICER C	ERTIFICATION		Arizona 02 NATIONAL REGISTER VERIFICATION				
As the designated State Liaison Officer for the Na- tional Historic Preservation Act of 1966 (Public Law 89-665), I hereby nominate this property for inclusion in the National Register and certify that it has been				I hereby certify that this property is included in the National Register.				
tional I 89-665) in the I	Historic Preservation A), I hereby nominate thi National Register and c	Act of 1966 (Publics property for inc certify that it has	ic Law clusion been			coperty is included	in the	
tional H 89-665) in the I evaluat forth by level o	Historic Preservation A), I hereby nominate thi	Act of 1966 (Publics is property for indicertify that it has there and procedu- twice. The recom- nomination is:	ic Law clusion been ares set amended	and a second		-		
tional H 89-665) in the I evaluat forth by level o	Historic Preservation A), I hereby nominate thi National Register and o ted according to the cri y the National Park Ser f significance of this m	Act of 1966 (Publics is property for indicertify that it has there and procedu- twice. The recom- nomination is:	ic Law clusion been ares set amended		National Register.	y and Historic Pred	servation	
tional H 89-665) in the H evaluat forth by level o Na	Historic Preservation A), I hereby nominate thi National Register and o ted according to the cri y the National Park Ser f significance of this m	Act of 1966 (Publics s property for ind certify that it has teria and procedue twice. The recommon indication is:	ic Law clusion been ares set amended		National Register. Chief, Office of Archeolog	y and Historic Pred	servation	
tional H 89-665) in the H evaluat forth by level o Na Name	Historic Preservation A), I hereby nominate thi National Register and o ted according to the cri y the National Park Ser f significance of this m ational State	Act of 1966 (Public s property for ind certify that it has teria and procedu- twice. The recom- nomination is: Local	ic Law clusion been ares set mended		National Register. Chief, Office of Archeolog Date ATTEST:	y and Historic Pred	servation	
tional H 89-665) in the H evaluat forth by level o Na Name	Historic Preservation A), I hereby nominate thi National Register and o ted according to the cri y the National Park Ser f significance of this m ttional State	Act of 1966 (Public s property for ind certify that it has teria and procedu- twice. The recom- nomination is: Local	ic Law clusion been ares set mended		National Register. Chief, Office of Archeolog Date ATTEST:	y and Historic Pred	servation	
tional H 89-665) in the H evaluat forth by level o Na Name	Historic Preservation A), I hereby nominate thi National Register and o ted according to the cri y the National Park Ser f significance of this m ttional State	Act of 1966 (Public s property for ind certify that it has teria and procedu- twice. The recom- nomination is: Local	ic Law clusion been ares set mended		National Register. Chief, Office of Archeolog Date ATTEST:	y and Historic Pred	servation	

٦

Form 10-300a (July 1969) UNITED STATES DEPARTMENT OF THE INTERIOR NATIONAL PARK SERVICE STATE

Arizona

NATIONAL REGISTER OF HISTORIC PLACES

INVENTORY - NOMINATION FORM

Apache FOR NPS USE ONLY

ENTRY NUMBER

DATE

(Continuation Sheet)

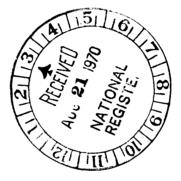
(Number all entries)

9. Major Bibliographical References (Continued)

American Museum of Natural History, New York

Steen, Charlie R.

1966 Excavations at Tse Ta-a. Archeological Research Series 9. National Park Service, Washington, D. C.



≓ vî Fa